



56-channel GPS Receiver with 1-channel Digital Output and 1-channel PPS Output plus Active External GPS Antenna

#### **■** Introduction

The GPS-721U-MRTU module provides high sensitivity and low power consumption with an ultra small form factor. The GPS module is powered by a u-blox solution and provides superior sensitivity and performance, even in an urban environment, or an environment that features dense foliage.

#### **■** Features

- 56-channel GPS Receiver
- RS-485 Interface supports either the DCON or the Modbus RTU Protocol
- RS-232 supports the NMEA 0183 v3.0 Format, as well as either the DCON or Modbus RTU Protocol
- 1-channel Digital Output, 1-channel PPS Output (1 pulse/s), RS-485, and RS-232 Interfaces
- PPS: 100 ms pulse/s output for precise timekeeping and time measurement
- Fully compatible with SBAS (WAAS, EGNOS, MSAS)









## Applications

- Satellite Time Correction
- Personal Positioning and Navigation
- Automotive Navigation
- Marine Navigation

### **■ I/O Specifications**

Digital Output		
Channels	1 (Sink)	
Туре	Non-isolated Open Collector	
Current	100 mA	
Load Voltage	+5 VDC ~ +30 VDC	

#### System Specifications

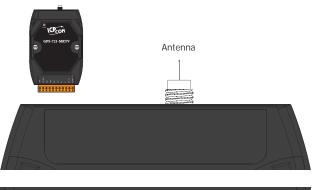
<b>GPS</b> Receive	r		
Chip		u-blox Solution	
Frequency		L1 1575.42 MHz, C/A Code	
Channels		56	
Position Accuracy	Autonomous	2.5 m	
	SBAS	2.0 m	
Max. Altitude		< 50000 m	
Max. Velocity		< 500 m/s	
Acquisition Time		Cold Start (Open Sky) = 29 s (Typical)	
Committee de la	Tracking	Up to -161 dBm	
Sensitivity	Cold start	Up to -148 dBm	
Protocol Support		NMEA 0183 version 2.3 (compatible to 3.0)	
<b>GPS Output</b>			
PPS		1 pulse per second output (Default 100 ms pulse/sec)	
RS-232 Interface		GPS Data Output	
LED Indicato	ors		
Power/Communication		1	
GPS		3	
Power			
Protection		Power Reverse Polarity Protection	
Frame Ground for ESD Protection		Yes	
Required Supply Voltage		+10 VDC ~ +30 VDC (Non-regulated)	
Power Consumption		0.8 W	
Mechanical			
Dimensions (L x W x H)		117 mm x 72 mm x 35 mm	
Environment	:		
Operating Tem	perature	-25 to +75°C	
Storage Temperature		-40 to +85°C	
Humidity		5 to 95% RH, Non-condensing	

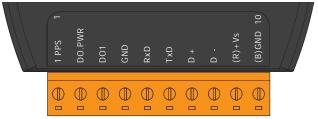
ICP DAS CO., LTD Website: http://www.icpdas.com Vol. 2019.09 1/3

### Wiring

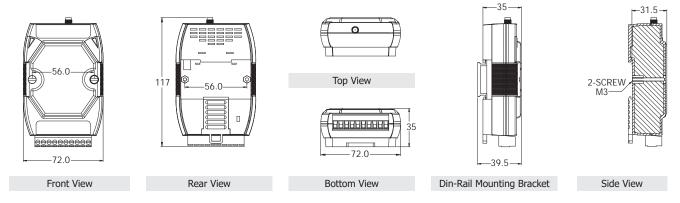
Output Type	ON State LED ON Readback as 1	OFF State LED OFF Readback as 0
	Relay ON	Relay OFF
Drive Relay	DO.PWR DOX DO.GND	DO.PWR DOX DO.GND
Resistance Load	DO.PWR DOX DO.GND	DO.PWR DOX DO.GND

### **Appearance**

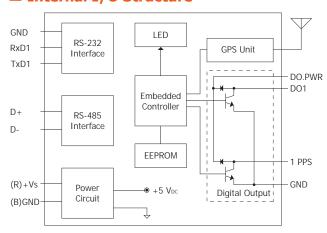




# **■** Dimensions (Units: mm)



## **■ Internal I/O Structure**



### Ordering Information

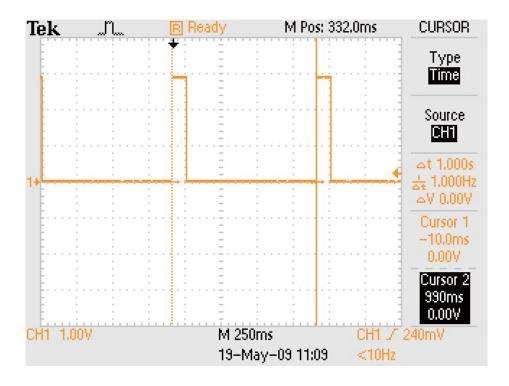
GPS-721II-MRTII CR	GPS Receiver with 1-channel Digital Output and 1-channel PPS Output (RoHS)	

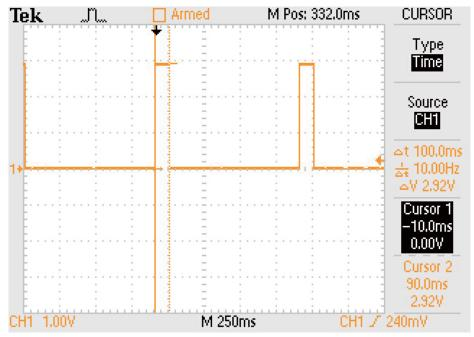
#### Accessories

ANT-115-03 CR	4PI81K0000001	5 m Active External GPS Antenna (SMA Plug) (RoHS)



# 1 Pulse Per Second (PPS - Pulse Duration is 100 ms)





The Global Positioning System (GPS) can also be used as a time reference for radio clocks, but requires an accurate 1PPS output to be reliably used for time signals

A pulse per second (PPS) is an electrical signal that very precisely indicates the start of a second. PPS signals are output by various types of precision clock, including some models of GPS receivers. Depending on the source, properly operating PPS signals have an accuracy ranging from a few nanoseconds to a few milliseconds.

PPS signals are used for precise timekeeping and time measurement. One increasingly common use is in computer timekeeping, including the NTP protocol. Since GPS is considered a stratum-0 source, a common use for the PPS signal is to connect it to a PC using a low-latency, low-jitter wire connection and allow a program to synchronize with it: this makes the PC a stratum-1 time source. Note that because the PPS signal does not specify the time, but merely the start of a second, one must combine the PPS function with another time source that provides the full date and time in order to ascertain the time accurately and precisely.

ICP DAS CO., LTD Website: http://www.icpdas.com Vol. 2019.09 1/3